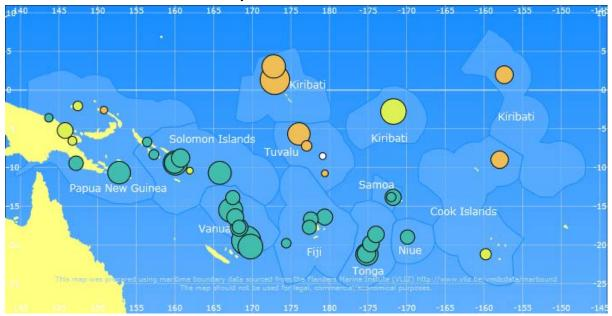

scopic Spatial Summary


Seasonal Climate Outlook for the period October to December 2013



Legend







No bias in forecast (Climatology)

Larger bubbles represent higher forecast skill (based on LEPS scores)

System	Outlook	Skill
Cook Islands (rainfall mm) 3mth SSTa's 1 and 9 (Jun- Aug 2013)	Below Normal: Penrhyn Normal: Rarotonga	Range: moderate - high Average: good
Fiji (rainfall mm) 3mth SOI Values - 3 months (Jun-Aug 2013)	Normal: Rotuma Normal to Above Normal: Nausori Above Normal: Labasa Airfield, Lakeba, Lautoka, Nabouwalu, Nadi Airport, Navua, Penang, Suva, Vunisea & Yasawa	Range: very low - high Average: good
Kiribati (rainfall mm) 3mth SSTa's 1 and 9 (Jun- Aug 2013)	Below Normal: Butaritari rainfall, Kiritimati rainfall & Tarawa rainfall Normal: Kanton rainfall	Range: high - exceptional!! Average: very high
Niue (rainfall mm) 3mth SSTa's 1 and 9 (Jun-Aug 2013)	Above Normal: Alofi	Range: good Average: good
Papua New Guinea (rainfall mm)	Below Normal: Kavieng Normal: Madang, Momote & Nadzab	Range: low - very high

System	Outlook	Skill
3mth SSTa's 1 and 9 (Jun- Aug 2013)	Above Normal: Misima, Port Moresby & Wewak	Average: good
Samoa (rainfall mm) 3mth SOI Values - 3 months (Jun-Aug 2013)	Above Normal: Afiamalu, Apia, Faleolo & Nafanua	Range: low - high Average: moderate
Solomon Islands (rainfall mm) 1mth SST Indices 1 and 9 - 1 month (Aug 2013)	Normal to Above Normal: Kirakira rainfall Above Normal: Auki rainfall, Henderson Rainfall, Honiara Rainfall, Lata Rainfall, Munda Rainfall & Taro Rainfall	Range: very low - very high Average: high
Tonga (rainfall mm) 3mth SSTa's 1 and 9 (Jun-Aug 2013)	Above Normal: Fua'amotu, Ha'apai, Niuafo'ou, Niuatoputapu, Nuku'alofa & Vava'u	Range: low - very high Average: high
Tuvalu (rainfall mm) 3mth SOI Values - 3 months (Jun-Aug 2013)	Below Normal: Nanumea Rainfall, Niulakita Rainfall & Nui Rainfall Climatology: Funafuti Rainfall	Range: very low - very high Average: moderate
Vanuatu (rainfall mm) 3mth SSTa's 1 and 9 (Jun- Aug 2013)	Normal to Above Normal: Sola Above Normal: Aneityum, Bauerfield, Lamap, Pekoa, Portvila & Whitegrass	Range: good - exceptional!! Average: high

 LEPS
 very low
 low
 moderate
 good
 high
 very high
 exceptional

 SCALE
 LEPS<0%</th>
 0%<=LEPS<5% 5%<=LEPS<10%10%<=LEPS<15%15%<=LEPS<25%25%<=LEPS<35%LEPS>=35%

The Commonwealth of Australia makes no statements, representations, or warranties about the accuracy or completeness of, and you should not rely on, any information contained in this report. Despite our best efforts, the Commonwealth of Australia makes no warranties that the information in this publication is free of numerical errors. The Commonwealth of Australia disclaims all responsibility and all liability (including without limitation, liability in negligence) for all expenses, losses, damages and costs you might incur as a result of the information being inaccurate or incomplete in any way, and for any reason. Any maritime boundaries shown here have been sourced from Flanders Marine Institute (VLIZ) (http://www.vliz.be/vmdcdata/marbound/). The map should not be used for legal, commercial/economical purposes.